## cgr@wiltshire.gov.uk

## **Information Sheet**

## Area Name – Netheravon

#### Community Governance Review Terms of Reference and LGBCE Guidance

#### **Proposed Schemes**

#### NE1 – Proposed by Netheravon Parish Council

#### Boundary changes

Netheravon Parish Council wishes to change the parish boundary with Figheldean Parish to encompass Netheravon Cemetery, the Married Service Quarters (MSQ) on Choulston Close and Kerby Avenue and Airfield Camp and associated MOD Grounds.

#### Reason for Request

The current boundary of Netheravon Parish with Figheldean Parish is detailed below which is dictated by the flow of the river Avon, which has resulted in a number of key elements of the village falling into the Figheldean parish. Netheravon Parish Council are attempting to engender a community spirit but has been hindered by the parish boundary.

<u>Netheravon Cemetery</u> – The Netheravon Parish Cemetery which is located with Netheravon Church is currently located in Figheldean Parish. The Cemetery is owned and maintained by Netheravon Parish Council and should therefore lie within our boundary.

<u>MSQ</u> – The MSQs are located at Choulston Close and Kerby Avenue and house approximately 100 service families. Their postal addresses are detailed as Netheravon and are therefore considered part of Netheravon village but lie within the Figheldean parish. The Service families identify themselves with Netheravon rather than Figheldean.

The children of primary school age attend Netheravon All Saints School as it is the nearest school to the MSQs. Additionally, there is a large service community within the village and Netheravon Parish Council are fostering relationships with the service community to include them in village events, identify and assist with their unique needs and promote inclusion with our service personnel. Funding which they may require would not necessarily come from Netheravon Parish Council, however we are happy to take on that responsibility as they may be overlooked by the Figheldean Parish Council.

The Netheravon Parish Council also want to include these MSQs in our Emergency Plans.

<u>Airfield Camp Sports Ground</u> – Netheravon village has recently started up a football team called Netheravon Wanderers. This team is formed of both villagers and service personnel who live in the MSQs at Choulston Close and Kerby Avenue. The

### Community Governance Review 2022-2023

#### cgr@wiltshire.gov.uk

team have set up their home pitch at the sports ground by Airfield Camp. This venture has been partly funded by private donors from the village and from the Netheravon Parish Council precept. The boundary change would ensure that the team play their home fixtures in Netheravon Parish rather than Figheldean Parish, who have their own team. This again is engendering those links with the village and our service personnel.

The Parish Council feel that all of the points above should be considered as valid reasons for the boundary change, which would further enhance the village, serve all that live in the village and foster better relationships with our service personnel.

### **Background Information**

Parish Electorates - August 2022 Netheravon - 840 Electorate Enford - 502 Figheldean - 430 Fittleton cum Haxton - 194 Shrewton – 1,518

Projected Electorate for 2026 (including any known planned large development)

Netheravon – 872 projected

Enford - 522 projected

Figheldean – 446 projected

Fittleton cum Haxton - 201 projected

Shrewton – 1,522 projected

Council Tax by Parish, including Police and Fire Precepts

This data is provided for information, however please note that Community Governance Reviews cannot use the level of precept in affected areas as justification to approve or disapprove of a scheme.

Council Tax Schedule 2022/23 (annually)	Band A (£)	Band B (£)	Band C (£)	Band D (£)	Band E (£)	Band F (£)	Band G (£)	Band H (£)
Netheravon								
Parish								
Council	1,347.73	1,572.36	1,796.98	2,021.61	2,470.86	2,920.10	3,369.35	4,043.22

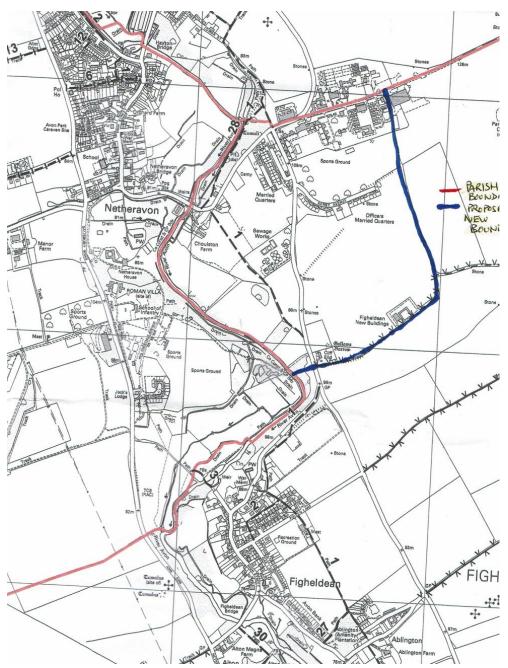
# Community Governance Review 2022-2023

Enford Parish Council	1,349.74	1,574.70	1,799.65	2,024.62	2,474.54	2,924.45	3,374.37	4,049.24
Figheldean Parish Council	1,365.31	1,592.86	1,820.41	2,047.97	2,503.08	2,958.17	3,413.29	4,095.94
Fittleton cum Haxton	1,345.91	1,570.23	1,794.55	2,018.88	2,467.53	2,916.16	3,364.80	4,037.76
Shrewton	1,327.51	1,548.76	1,770.01	1,991.27	2,433.78	2,876.27	3,318.79	3,982.54

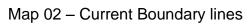
# cgr@wiltshire.gov.uk

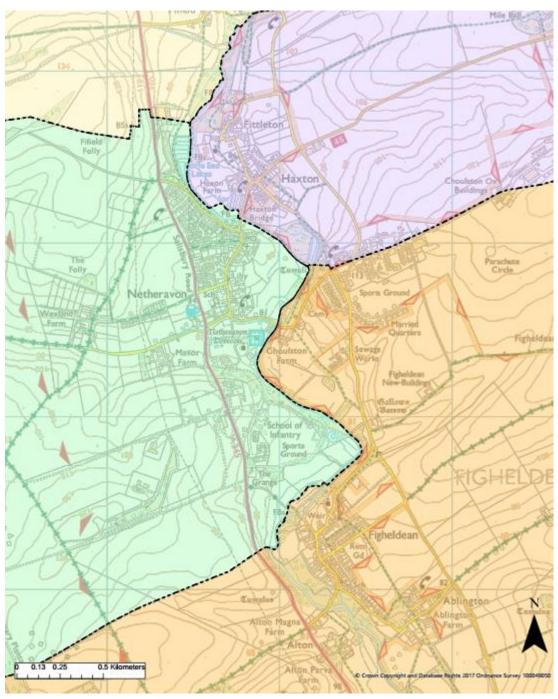
# Maps of Area

Map 01 - Provided by Netheravon PC



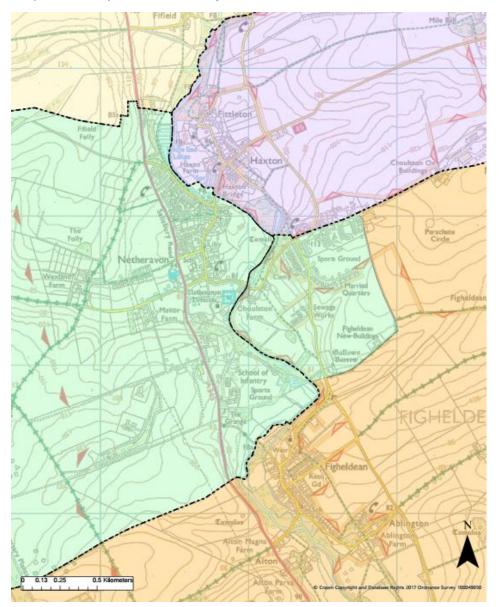
# cgr@wiltshire.gov.uk





# Community Governance Review 2022-2023

cgr@wiltshire.gov.uk



Map 03 – Proposed Boundary Lines